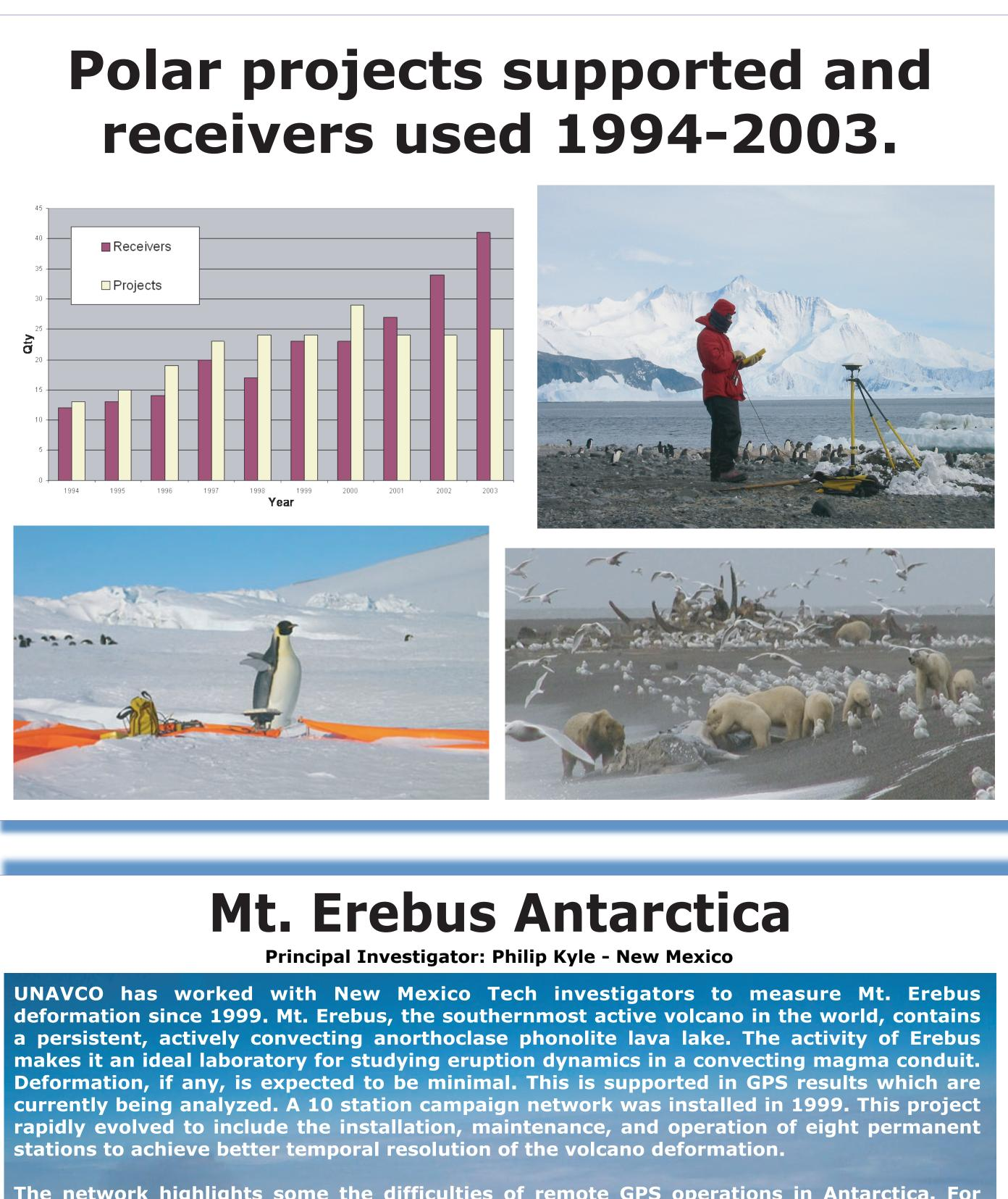






UNAVCO provides year round support for scientific applications of GPS to the NSF Office of Polar Programs (NSF/OPP). Support is provided to a wide range of disciplines, including glaciology, geophysics, geology, volcanology, and biology. The applications of GPS range from crustal deformation and ice dynamics surveys to mapping and GIS applications. This support includes pre-season planning, field support, and postseason follow-up, as well as development work for supporting new applications. Every year over 30 individual projects are supported in both the Arctic and Antarctic, and UNAVCO maintains a "satellite" facility at McMurdo Station, Antarctica during the austral summer research season. UNAVCO provides a full range of support services including GPS equipment, training, project planning, field support, technical consultation, data processing and data archiving.

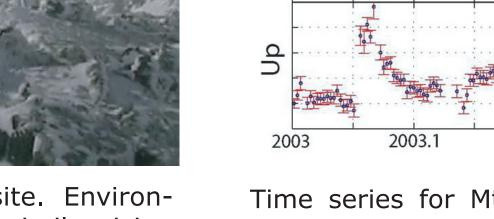




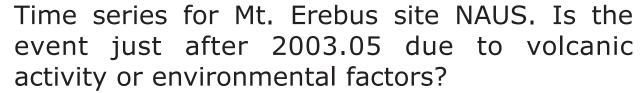
The network highlights some the difficulties of remote GPS operations in Antarctica. For example, the electronics are subjected to extreme cold below the manufacturers specifications, it is difficult to maintain power through the four months of winter darkness, and environmental factors such as rime ice may cause erroneous data interpretations.



Mt Erebus Crate

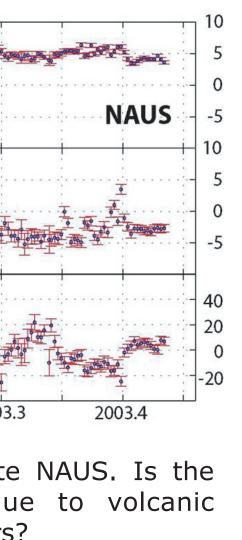


Rime icing at a Mt. Erebus site. Environmental sensor data indicated similar icing was likely just after 2003.05.



# **UNAVCO Support to the National Science Foundation Office of Polar Programs**






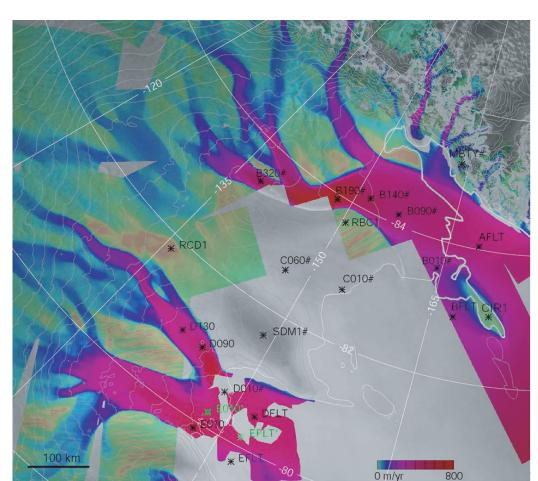
The introduction of the low power, high memory Trimble 5700 receiver system to the UNAVCO pool was spearheaded by the polar programs' unique equipment and logistical requirements. Their low power consumption has reduced the numbers of batteries and solar panels that are often flown to remote locations. These receivers allow for continuous data collection to internal memory for several months, which has resulted in many applications to look at both spatial and temporal variations over weeks to years, such as the TIDES and Bench Glacier projects featured here, as well as post seismic displacements from earthquakes such as the 2002 Denali fault rupture.



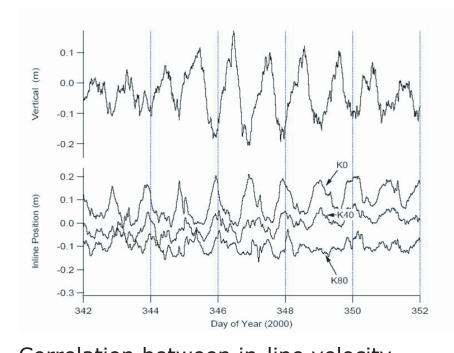
The large variety of GPS applications in Antarctica provides an excellent opportunity to field test new products for suitability to UNAVCO supported work.




are easy to transport, require a minimum of equipment for installation, and ensure a fixed height and centered antenna at future occupations. Mount shown designed by Mike Willis, The Ohio State University.



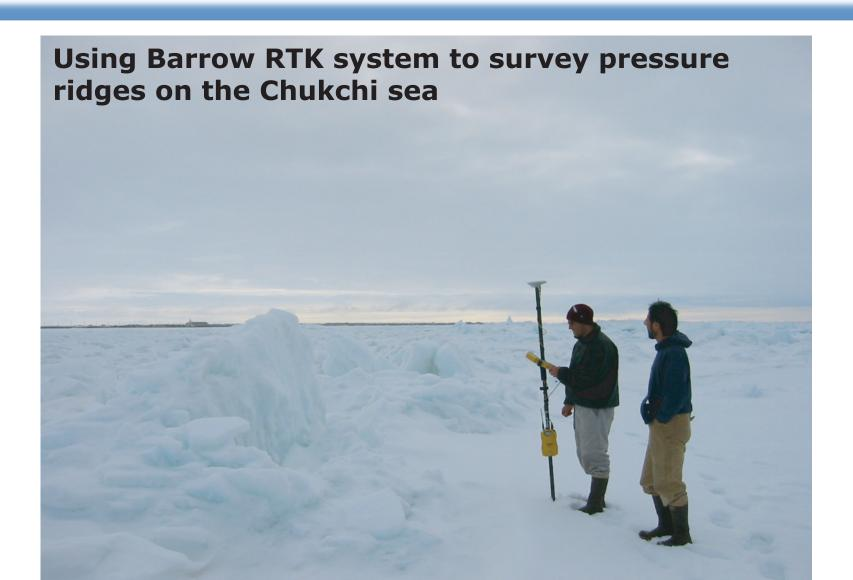
TIDE project GPS site locations




Correlation between in-line velocity and ocean tide on Ice Stream D

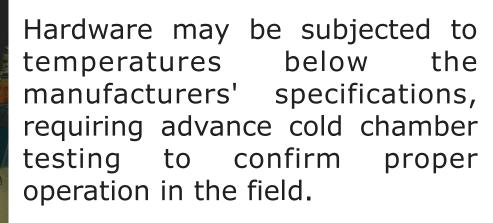


Ice from the West Antarctic Ice Sheet (WAIS) flows to the sea through a series of icestreams; the factors controlling the flow of the ice streams are not well understood. Recent observations give a brief glimpse of the surprisingly sensitive reaction of the ice streams to tidal oscillations. Measuring the response of the ice streams to the rise and fall of the tide is an excellent natural "experiment" to improve understanding of controls on the ice streams, and improve the ability to model the WAIS. Twenty-one GPS receivers were depolyedd in arrays on ice streams E, D, C and the Whillans Ice Stream (B), and at fixed base stations to record vertical and horizontal components of ice stream motion and to correlate these motions to ocean tides in the Ross Sea over two tidal cycles. Passive seismic sensors were also deployed in conjunction with the GPS units.



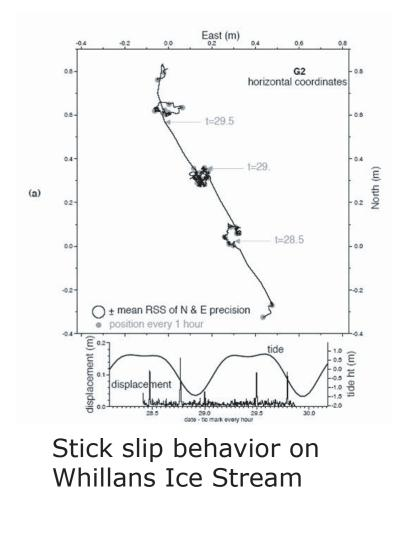
## Technology







Co-PI Robert Bindschadler setting out GPS stations



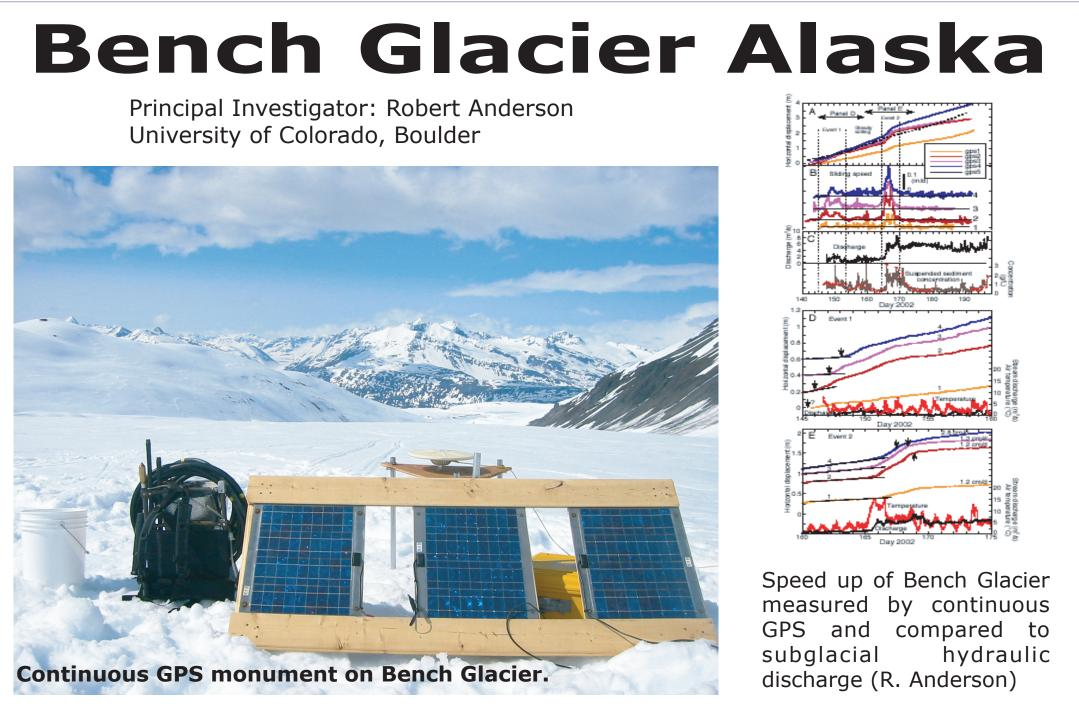
### **Polar RTK Stations**

**UNAVCO** supports scientific use of real-time kinematic (RTK) GPS broadcasting systems in Barrow, Alaska and McMurdo Station, Antarctica. The dual-frequency survey system provides centimeter level differential corrections, simplifying many GPS survey tasks that would otherwise require collection and post-processing of raw data. The Barrow system is also set up for post-processed static and kinematic surveys over 100km away from the base, and a dedicated GPS data processing computer is set up at the Barrow Arctic Science Consortium facility. A portable repeater is also available to ensure line-of-sight radio coverage for RTK work within the Barrow Environmental Observatory (BEO). A similar system will be installed at the University of Alaska Fairbanks Toolik Field Station in 2004, also on Alaska's North Slope, with an emphasis on commonality with the Barrow system.









Continuous GPS receivers were deployed to document the surface velocity field on this 7km long glacier in Alaska's Chugach Range over the course of the beginning of the melt season. In field efforts in 1999 and 2000, an upglacier traveling wave of high surface velocity was documented, which presumably reflects a wave of enhanced sliding at the bed. It travels at 200-250m/day, and lasts on the order of a few days at any particular site. This wave is difficult to document using optical surveying methods (used in 1999), and shows up much more clearly in continuous GPS data (which was used in 2000 at one site). The sharp arrival of the surface speed anomaly, its duration, its peak speed, and the related vertical motion of the ice surface, is best obtained using GPS rather than optical methods. The processed GPS data will be used to document the wavelength, speed and amplitude of the wave as it progresses up-glacier. This will be done in concert with documentation of the water balance on the glacier in order to separate the surface speed into a deformation and sliding component to relate the speed anomaly to changes in basal hydraulics.

### Barrow, Alaska **Schoolyard Program**



In conjunction with the installation of a GPS surveying system in Barrow, Alaska (the northernmost town in the U.S.), UNAVCO staff participated in the Barrow Schoolyard program - an NSF funded educational outreach activity to connect grade school students with scientific visitors to Barrow. The UNAVCO seminar included a talk and demonstration of how GPS positioning works, a slideshow of GPS research from pole to pole, and a hands-on GPS "easter egg hunt" using both handheld navigation receivers and an RTK system.

